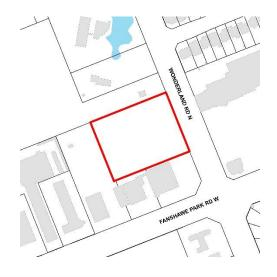


# NOTICE OF REVISED APPLICATION AND PUBLIC MEETING

## Official Plan and Zoning By-law Amendments

## 1761 Wonderland Road North



File: OZ-9178

**Applicant: 1830145 Ontario Limited** 

What is Proposed?

Official Plan and Zoning amendments to allow:

- A 17-storey apartment building with 228 residential dwelling units
- Special zoning provisions to establish a maximum building height, 1200m<sup>2</sup> of commercial space on the main and second floor and establish a standard commercial parking rate, reduced residential parking requirements and to add pharmacy as an additional permitted use.



## YOU ARE INVITED!

Further to the Notice of Application you received on March 4, 2020, and a public meeting held October 19, 2020 you are invited to another public meeting of the Planning and Environment Committee to be held:

Meeting Date and Time: Monday, November 30, 2020, no earlier than 4:00 p.m.

Meeting Location: City Hall, 300 Dufferin Avenue, 3rd Floor

Please refer to the enclosed Public Participation Meeting Process insert.

For more information contact:

Alanna Riley ariley@london.ca 519-661-CITY (2489) ext. 4579 Development Services, City of London 300 Dufferin Avenue, 6<sup>th</sup> Floor, London ON PO Box 5035 N6A 4L9 File: OZ-9178 To speak to your Ward Councillor:

Josh Morgan joshmorgan@london.ca 519-661-CITY (2489) ext. 4007

london.ca/planapps

If you are a landlord, please post a copy of this notice where your tenants can see it. We want to make sure they have a chance to take part.

Date of Notice: November 5, 2020

## **Application Details**

Commonly Used Planning Terms are available at london.ca/planapps.

#### **Requested Amendment to the Current Official Plan**

To add a Specific Area Policy to Chapter 10 (Policies for Specific Areas) to permit a high-rise form within the Neighbourhood Commercial Node designation having a maximum residential density of 226 units/ha.

#### Requested Amendment to The London Plan (New Official Plan)

To add a Specific Area Policy in the Shopping Area Place Type to permit a building form having a maximum height of 17 storeys, exclusive of the mechanical penthouse.

#### **Requested Zoning By-law Amendment**

To change the zoning from a Holding Neighbourhood Shopping Area Special Provision (h-17/h-103/NSA5(5)) Zone to a holding Neighbourhood Shopping Area Special Provision Bonus (h-17/h-103/NSA5(5)/NSA3(\_\_)\*B(\_)) Zone to permit a maximum density of 226 units per hectare, a maximum height of 63 metres, off street parking of 322 spaces, a maximum of 1200m² of non-residential space within an apartment building, a maximum of 600m² of Gross Floor Area (GFA) for an individual permitted non-residential use, exclude this Zone variation from the compound zoning permissions of Section 3.9 1) of the Zoning By-law and add pharmacy as an additional permitted use. Council may also consider the application of a bonus zone to implement the above zoning amendment. Changes to the currently permitted land uses and development regulations are summarized below. The complete Zoning By-law is available at london.ca/planapps.

#### **Current Zoning**

**Zone:** Holding Neighbourhood Shopping Area Special Provision (h-17/h-103/NSA5(5)) Zone **Permitted Uses:** bake shops, catalogue stores, clinics, convenience service establishments, day care centres, duplication shops, financial institutions, food stores, libraries, medical/dental offices, offices, personal service establishments, restaurants, retail stores, service and repair establishments, studios, video rental establishments, and brewing on premises establishment and supermarket

Special Provision(s): i) Gross floor area maximum (for supermarket use) 3,600m<sup>2</sup>, ii)

maximum front yard setback 3 metres

Height: 8 metres

#### **Requested Zoning**

**Zone:** Holding Neighbourhood Shopping Area Special Provision Bonus (h-17/h-103/NSA5(5)/NSA3(\_\_)\*B(\_)) Zone

**Permitted Uses:** bake shops, catalogue stores, clinics, convenience service establishments, day care centres, duplication shops, financial institutions, food stores, libraries, medical/dental offices, offices, personal service establishments, restaurants, retail stores, service and repair establishments, studios, video rental establishments, and brewing on premises establishment, supermarket, any use permitted in the NSA1 Zone and an apartment building with any or all of the other permitted uses on the first and/or second floor.

**Special Provision(s):** To permit an apartment building with a maximum density of 226 units per hectare, a maximum of 228 residential dwelling units, a maximum height of 63 metres, off street parking of 322 spaces, a maximum of 1200m² of non-residential space within an apartment building, a maximum of 600m² of Gross Floor Area (GFA) for an individual permitted non-residential use, exclude this Zone variation from the compound zoning permissions of Section 3.9 1) of the Zoning By-law and define pharmacy as an additional permitted use.

Residential Density: 226 units per hectare

Height: 63m (17-storeys)

The City may also consider holding provisions.

#### **Planning Policies**

Any change to the Zoning By-law must conform to the policies of the Official Plan, London's long-range planning document. These lands are currently designated as Neighbourhood Commercial Node in the Official Plan, which permits small retail stores; food stores; pharmacies; convenience commercial uses; personal services; financial institutions; service-oriented office uses such as real estate, insurance and travel agencies; community facilities such as libraries or day care centres; professional and medical/dental offices; small-scale restaurants; commercial recreation establishments; and similar uses that draw customers from a neighbourhood-scale trade area. Residential units above ground floor commercial uses may be allowed. Multi-family high or medium density residential uses may also be permitted through a zoning by-law amendment application, concurrent site plan application and

consideration of design features which allow integration of the two uses. Zoning on individual sites or areas may be for less than the full range of permitted uses.

The subject lands are in the Shopping Area Place Type in *The London Plan*, permitting a broad range of retail, commercial and residential uses.

## How Can You Participate in the Planning Process?

You have received this Notice because someone has applied to change the zoning of land located within 120 metres of a property you own, or your landlord has posted the public meeting notice in your building. The City reviews and makes decisions on such planning applications in accordance with the requirements of the *Planning Act*. If you previously provided written or verbal comments about this application, we have considered your comments as part of our review of the application and in the preparation of the planning report and recommendation to the Planning and Environment Committee. The additional ways you can participate in the City's planning review and decision making process are summarized below. For more detailed information about the public process, go to the <u>Participating in the Planning Process</u> page at <u>london.ca</u>.

Please also note that this application is being circulated during the State of Emergency issued by the Province of Ontario. As a result, in-person services are not available at this time.

#### **See More Information**

You can review additional information and material about this application by:

- · Contacting the City's Planner listed on the first page of this Notice; or
- Viewing the application-specific page at <a href="london.ca/planapps">london.ca/planapps</a>

#### **Future Opportunity to View the Application**

When the City of London returns to operations that support in-person viewing, please contact the City's Planner listed on the first page of this Notice to confirm the office location of the Planner and the times that the office is open.

#### **Attend This Public Participation Meeting**

The Planning and Environment Committee will consider the requested zoning changes at this meeting, which is required by the *Planning Act*. You will be invited to provide your comments at this public participation meeting. A neighbourhood or community association may exist in your area. If it reflects your views on this application, you may wish to select a representative of the association to speak on your behalf at the public participation meeting. The Planning and Environment Committee will make a recommendation to Council, which will make its decision at a future Council meeting.

## What Are Your Legal Rights?

#### **Notification of Council Decision**

If you wish to be notified of the decision of the City of London on the proposed zoning by-law amendment, you must make a written request to the City Clerk, 300 Dufferin Ave., P.O. Box 5035, London, ON, N6A 4L9, or at <a href="docservices@london.ca">docservices@london.ca</a>. You will also be notified if you speak to the Planning and Environment Committee at the public meeting about this application and leave your name and address with the Secretary of the Committee.

#### Right to Appeal to the Local Planning Appeal Tribunal

If a person or public body would otherwise have an ability to appeal the decision of the Council of the Corporation of the City of London to the Local Planning Appeal Tribunal but the person or public body does not make oral submissions at a public meeting or make written submissions to the City of London before the by-law is passed, the person or public body is not entitled to appeal the decision.

If a person or public body does not make oral submissions at a public meeting or make written submissions to the City of London before the by-law is passed, the person or public body may not be added as a party to the hearing of an appeal before the Local Planning Appeal Tribunal unless, in the opinion of the Tribunal, there are reasonable grounds to do so.

For more information go to <a href="http://elto.gov.on.ca/tribunals/lpat/about-lpat/">http://elto.gov.on.ca/tribunals/lpat/about-lpat/</a>.

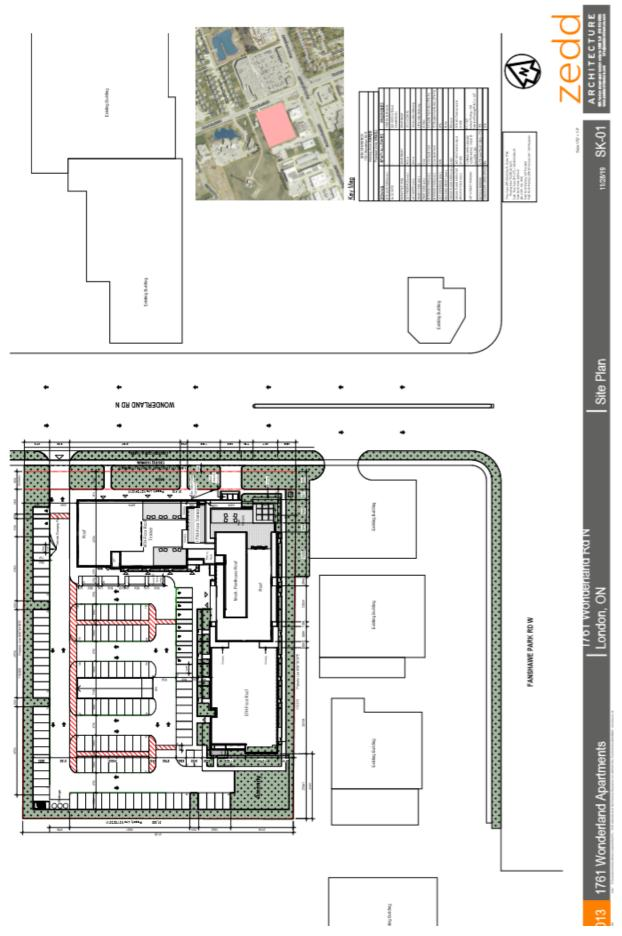
#### **Notice of Collection of Personal Information**

Personal information collected and recorded at the Public Participation Meeting, or through written submissions on this subject, is collected under the authority of the *Municipal Act*, 2001,

as amended, and the *Planning Act*, 1990 R.S.O. 1990, c.P.13 and will be used by Members of Council and City of London staff in their consideration of this matter. The written submissions, including names and contact information and the associated reports arising from the public participation process, will be made available to the public, including publishing on the City's website. Video recordings of the Public Participation Meeting may also be posted to the City of London's website. Questions about this collection should be referred to Cathy Saunders, City Clerk, 519-661-CITY(2489) ext. 4937.

The City of London is committed to providing accessible programs and services for supportive and accessible meetings. We can provide you with American Sign Language (ASL) interpretation, live captioning, magnifiers and/or hearing assistive (t coil) technology. Please contact us at <a href="mailto:developmentservices@london.ca">developmentservices@london.ca</a> by September 14, 2020 to request any of these services.

## **Site Concept**




The above image represents the applicant's proposal as submitted and may change.

## **Building Renderings**



Conceptual Rendering – Intersection



Conceptual Rendering – East View

The above images represent the applicant's proposal as submitted and may change.

As part of the City's ongoing efforts to slow the spread of COVID-19, and in keeping with the regulations and guidelines provided by the Province of Ontario, the Public Participation Meeting process has been modified. The capacity for individuals in City Hall meeting rooms and the Council Chambers Public Gallery will reflect the requirement for 2m physical distancing, with designated seating and standing areas being provided.

Please refer to the public meeting notice for all options available for you to participate in the planning process.

#### **Public Participation Meeting (PPM) Process**

- Members of the public are asked to "pre-register" to speak in person at a PPM. Speakers will be limited to five minutes of verbal presentation.
  - Pre-register by calling 519-661-2489 ex. 7100; or by emailing <u>PPMClerks@london.ca</u>
     Please indicate the PPM subject matter when contacting the Clerk's Office. Registrations will be confirmed.<sup>1</sup>
  - When pre-registering, members of the public will have a brief COVID-19 health screening and will be asked to self-screen prior to entering City Hall.
  - When pre-registering, members of the public will be advised which meeting room to attend on the second floor of City Hall.
- Presentations will be strictly verbal; any other submission of photos, slides
  or written information must be made outside of the PPM. These can be
  forwarded to the Planner associated with this application and/or to the
  registration email, noted above. In order to be considered, all submissions
  should be made prior to the Council meeting when the Planning and
  Environment Committee recommendation regarding the subject matter is
  considered.

#### Public Participation Meeting (PPM) Process – At the meeting

- Members of the public should self-screen before entering City Hall. You likely will be greeted by security upon entering the building.
- Members of the public should convene in the assigned seating, in the appropriate meeting room for the PPM as noted in the pre-registration.
- Each committee room will broadcast the meeting taking place in the Council Chambers.
- City Staff will be in each room to assist members of the public.
- When appropriate, individual members of the public will have an opportunity to speak to the committee, using the camera/microphone in the committee room. Floor markings will indicate where to stand.

#### **Council Chambers**

- Committee members and staff will be present in the Chambers (physically, or by remote attendance).
- There will be no public access to the Council floor.

<sup>&</sup>lt;sup>1</sup> Notice of Collection of Personal Information – information is collected under the authority of the *Municipal Act, 2001*, as amended, and the *Planning Act,* 1990 RSO 1990, c.P. 13, and will be used by Members of Council and City of London staff in their consideration of this matter. Please see additional information on the enclosed Public Meeting Notice pages.