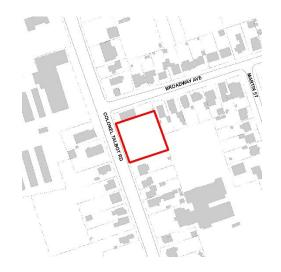


# NOTICE OF PLANNING APPLICATION & NOTICE OF PUBLIC MEETING

## **Zoning By-law Amendments**

# 4366 Colonel Talbot Road



File: Z-9676

Applicant: Lambeth Health Organization Inc. (c/o Siv-ik

Planning & Design Inc.)

What is Proposed?

Zoning amendment to allow:

- A stand-alone restaurant and drive-through facility with a total of 15 surface parking stalls, 10 stacking spaces and a single one-way exit driveway onto Colonel Talbot Road.
- Special provisions are requested to facilitate the development.



# LEARN MORE & PROVIDE INPUT

You are invited to provide comments and/or attend a public meeting of the Planning and Environment Committee to be held:

Meeting Date and Time: Tuesday, January 30, 2024, no earlier than 1:00 p.m.

Please monitor the City's website closer to the meeting date to find a more accurate meeting start time: <a href="https://london.ca/government/council-civic-administration/council-committee-meetings">https://london.ca/government/council-civic-administration/council-committee-meetings</a>

**Meeting Location:** The Planning and Environment Committee Meetings are hosted in City Hall, Council Chambers; virtual participation is also available, please see City of London website for details.

Please provide any comments by **December 18, 2023** 

For more information contact:

Michaella Hynes mhynes@london.ca 519-661-CITY (2489) ext. 4753 Development Services, City of London 300 Dufferin Avenue, 6<sup>th</sup> Floor, London ON PO Box 5035 N6A 4L9

File: Z-9676

london.ca/planapps

To speak to your Ward Councillor:

Anna Hopkins ahopkins@london.ca 519-661-CITY (2489) ext. 4009

If you are a landlord, please post a copy of this notice where your tenants can see it. We want to make sure they have a chance to take part.

Date of Notice: November 15, 2023

# **Application Details**

#### **Requested Zoning By-law Amendment**

Possible change to Zoning By-law Z.-1 FROM a holding Arterial Commercial (h-17\*h-18\*h-124\*AC2) Zone TO a Neighbourhood Shopping Area Special Provision (NSA5(\_)) Zone. Changes to the currently permitted land uses and development regulations are summarized below

The complete Zoning By-law is available at <a href="https://www.london.ca/planapps">www.london.ca/planapps</a>.

#### **Current Zoning**

Zone: Arterial Commercial (h-17\*h-18\*h-124\*AC2) Zone

**Permitted Uses:** Accessory dwelling units; converted dwellings; day care centres; emergency care establishments; existing dwellings; group home type 2; lodging housing class 2; animal hospitals; dwelling units, above the first floor; clinics; convenience stores; convenience service establishments; duplicating shops; florist shops; medical/dental laboratories; medical/dental offices; offices; personal service establishments; and studios.

Height: 10.0 metres

#### **Requested Zoning**

**Zone:** Neighbourhood Shopping Area Special Provision (NSA5(\_)) Zone **Permitted Uses:** Bake shops; catalogue stores; clinics; convenience service establishments; day care centres; duplicating shops; financial institutions; food stores; libraries; medical/dental offices; offices; personal service establishments; studios; video rental establishments; and brewing on premises establishment.

**Special Provisions:** Minimum interior side yard setback of 3.0 metres (9.8 feet) from any other zone boundary and 0.0 metres within the same NSA zone or the BDC(30) zone; maximum height of 9.0 metres whereas 8.0 metres is required; minimum of 8 drive through stacking spaces whereas 12 spaces are required; a minimum of 8 stacking spaces shall be provided for a drive through facility associated with a fast-food restaurant; a single-lane drive through exit shall be permitted onto Colonel Talbot Road; and a portion of the building will achieve a height of 8.0 metres of greater.

Height: 8.0 metres

The City may also consider the use of holding provisions, and additional special provisions to facilitate the proposed development.

#### **Planning Policies**

Any change to the Zoning By-law must conform to the policies of the Official Plan, London's long-range planning document. The subject lands are in the Main Streets Place Type, fronting on a Main Street/ Civic Boulevard (Colonel Talbot Road) in The London Plan. The subject lands are also in the Main Street Lambeth North designation in the Lambeth Village Core Neighbourhood of the Southwest Area Secondary Plan.

# How Can You Participate in the Planning Process?

You have received this Notice because someone has applied to change the Official Plan designation and the zoning of land located within 120 metres of a property you own, or your landlord has posted the notice of application in your building. The City reviews and makes decisions on such planning applications in accordance with the requirements of the Planning Act. The ways you can participate in the City's planning review and decision-making process are summarized below.

#### **See More Information**

You can review additional information and material about this application by:

- Contacting the City's Planner listed on the first page of this Notice; or
- Viewing the application-specific page at <u>london.ca/planapps</u>
- Opportunities to view any file materials in-person by appointment can be arranged through the file Planner.

#### **Reply to this Notice of Application**

We are inviting your comments on the requested changes at this time so that we can consider them as we review the application and prepare a report that will include Planning & Development staff's recommendation to the City's Planning and Environment Committee.

Planning considerations usually include such matters as land use, development intensity, and form of development.

#### **Attend This Public Participation Meeting**

The Planning and Environment Committee will consider the requested Official Plan and zoning changes at this meeting, which is required by the Planning Act. You will be invited to provide your comments at this public participation meeting. A neighbourhood or community association may exist in your area. If it reflects your views on this application, you may wish to select a representative of the association to speak on your behalf at the public participation meeting. Neighbourhood Associations are listed on the <a href="Neighbourgood">Neighbourgood</a> website. The Planning and Environment Committee will make a recommendation to Council, which will make its decision at a future Council meeting.

## What Are Your Legal Rights?

#### **Notification of Council Decision**

If you wish to be notified of the decision of the City of London on the proposed official plan amendment and/or zoning by-law amendment, you must make a written request to the City Clerk, 300 Dufferin Ave., P.O. Box 5035, London, ON, N6A 4L9, or at <a href="docservices@london.ca">docservices@london.ca</a>. You will also be notified if you speak to the Planning and Environment Committee at the public meeting about this application and leave your name and address with the Clerk of the Committee.

#### Right to Appeal to the Ontario Land Tribunal

If a person or public body would otherwise have an ability to appeal the decision of the Council of the Corporation of the City of London to the Ontario Land Tribunal but the person or public body does not make oral submissions at a public meeting or make written submissions to the City of London before the proposed official plan amendment is adopted, the person or public body is not entitled to appeal the decision.

If a person or public body does not make oral submissions at a public meeting or make written submissions to the City of London before the proposed official plan amendment is adopted, the person or public body may not be added as a party to the hearing of an appeal before the Ontario Land Tribunal unless, in the opinion of the Tribunal, there are reasonable grounds to add the person or public body as a party.

If a person or public body would otherwise have an ability to appeal the decision of the Council of the Corporation of the City of London to the Ontario Land Tribunal but the person or public body does not make oral submissions at a public meeting or make written submissions to the City of London before the by-law is passed, the person or public body is not entitled to appeal the decision.

If a person or public body does not make oral submissions at a public meeting or make written submissions to the City of London before the by-law is passed, the person or public body may not be added as a party to the hearing of an appeal before the Ontario Land Tribunal unless, in the opinion of the Tribunal, there are reasonable grounds to do so.

For more information go to <a href="https://olt.gov.on.ca/appeals-process/forms/">https://olt.gov.on.ca/appeals-process/forms/</a>.

#### **Notice of Collection of Personal Information**

Personal information collected and recorded at the Public Participation Meeting, or through written submissions on this subject, is collected under the authority of the Municipal Act, 2001, as amended, and the Planning Act, 1990 R.S.O. 1990, c.P.13 and will be used by Members of Council and City of London staff in their consideration of this matter. The written submissions, including names and contact information and the associated reports arising from the public participation process, will be made available to the public, including publishing on the City's website. Video recordings of the Public Participation Meeting may also be posted to the City of London's website. Questions about this collection should be referred to Evelina Skalski, Manager, Records and Information Services 519-661-CITY(2489) ext. 5590.

#### Accessibility

The City of London is committed to providing accessible programs and services for supportive and accessible meetings. We can provide you with American Sign Language (ASL) interpretation, live captioning, magnifiers and/or hearing assistive (t coil) technology. Please contact us at <a href="mailto:plantage-up-name="pl

# **Site Concept**

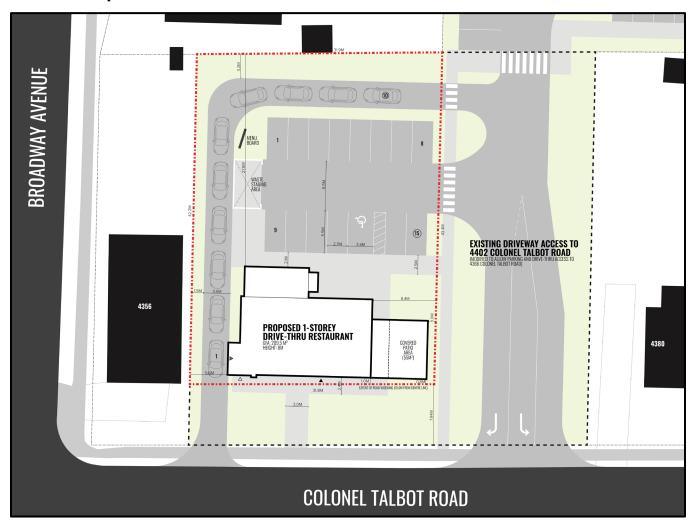


Figure 1. Site Concept Plan.

# Renderings



Figure 2. ISO View of Proposed Development.



Figure 3. Rendering of Proposed Development.



Figure 4. Rendering of Proposed Development.

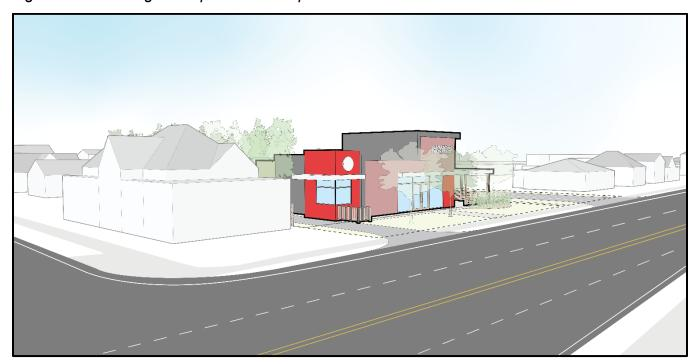


Figure 5. Rendering of Proposed Development.

The above images represent the applicant's proposal as submitted and may change.