



257 - 263 SPRINGBANK DRIVE LONDON, ONTARIO TREE ASSESSMENT REPORT FOR SITE PLAN APPROVAL

PREPARED BY: RON KOUDYS LANDSCAPE

ARCHITECTS INC

DATE: July, 2022

RKLA PROJECT #: 19-271



Michelle Peeters ON 2129A TM

MICHELLE PEETERS LANDSCAPE ARCHITECT

BLA, DIP. HORT. TECH, OALA, ISA CERTIFIED ARBORIST

CONTENTS

1.0	Introduction and Executive Summary	1
1.1	Introduction	1
1.2	Executive Summary	1
1.	2.1 Tree Species Composition	1
1.	2.2 Tree Removal and Preservation Recommendations	2
2.0	Subject Site and Scope of Work	2
3.0	Methodology	2
3.1	Health Assessment	3
3.2	Critical Root Zones and Tree Preservation Barriers	4
4.0	Boundary Trees & Trees Beyond Subject Site	4
4.1	Boundary Tree Legislation	4
4.2 Dev	Boundary Trees & Trees Beyond the Subject Site Associated with the	
5.0	Tree Inventory and Preservation/Removal Recommendations	6
5.1	Tree Data Chart	6
6.0	Potential Construction Impacts on Trees	9
6.1	Soil Compaction	9
6.2	Root Loss	9
6.3	Grade Changes	9
6.4	Mechanical Damage	.10
6.5	Changes to Exposure - Sun and Wind	.10
6.6	Soil Contamination	.10
6.7	Water Availability	.10
7.0	Construction Impact Mitigation Recommendations	11
7.1	Pre-construction recommendations	11
7.2	Recommendations related to the construction process	11
7.3	Post-construction recommendations	. 12
8.0	Disclaimer	. 12
9.0	Contact Information	. 13
10 0	Annendix Δ - Tree Preservation Drawing	1/1

1.0 Introduction and Executive Summary

1.1 Introduction

Ron Koudys Landscape Architects Inc. (RKLA) was retained to prepare a tree assessment report in conjunction with the proposed development at 257, 259 & 263 Springbank Drive in London Ontario. The intention of this report is to make recommendations for tree removal and preservation based on tree health/condition and the current site plan and grading/servicing plan.

1.2 EXECUTIVE SUMMARY

The inventory captured 52 individual trees and 5 vegetation units. Trees were identified within the subject site, on neighbouring properties and within the City ROW. No species classified as endangered, threatened, or 'at risk' under the Ontario Endangered Species Act, 2007, S.O. 2007, c. 6 were observed during the tree inventory. All trees observed are common and typical of the current land use. The subject site as well as the surrounding properties are not within a City of London defined Tree Protection Area (note that at the time of application for ZBA, the lands were within a Tree Protection Area, but as of the latest revision (December 21, 2021) to the Tree Protection By-law, the lands are no longer within a protected area.

Note that several boundary trees and trees within 3m of the subject site will be impacted by this development. See Section 4 of this report for additional information.

1.2.1 Tree Species Composition

The following chart includes all individually assessed trees. Vegetation units are not included.

%	QTY	BOTANICAL NAME	COMMON NAME
35%	18	Thuja occidentalis	White Cedar
19%	10	Celtis occidentalis	Hackberry
13%	7	Juglans nigra	Black Walnut
12%	6	Acer negundo	Manitoba Maple
8%	4	Picea abies	Norway Spruce
2%	1	Acer saccharinum	Silver Maple
2%	1	Acer spp	Maple
2%	1	Betula papyrifera	Paper Birch
2%	1	Fraxinus spp	Ash
2%	1	Pinus nigra	Austrian Pine
2%	1	Prunus sp	Cherry
2%	1	Ulmus pumilia	Siberian Elm
100%	52		

1.2.2 Tree Removal and Preservation Recommendations

- Acquire consent from the City Forestry Operations to remove 2 City owned/partially owned trees & 2 vegetation units. (tree #'s 20 & 21, veg #'s 3 & 4)
- Acquire consent from owner of 265 Springbank Drive for the removal of 7 boundary trees and trees beyond the subject site (tree #'s 39, 40, 44, 45, 46, 47 & 51)
- Acquire consent from owner of 187 Forest Hill Avenue for the removal of 1 vegetation unit (Veg # 5)
- Removal of interior trees where there is conflict with construction or individuals are in poor health/condition.
- Tree preservation fencing is to be installed prior to any grading or site work as per the details and layout on the tree preservation drawing.
- Follow all construction impact mitigation recommendations in this report.

2.0 SUBJECT SITE AND SCOPE OF WORK

The subject site is located at the North West corner of Springbank Drive and Forest Hill Ave in the Southcrest neighbourhood of London, Ontario. It is comprised of three properties known as 257, 259 & 263 Springbank Drive. It is bordered to the north and west by single family residential lots. The site is currently occupied by three single family dwellings and one out building.

Existing trees are located primarily along lot lines, existing fence lines, and associated with the existing buildings. Municipal #265 Springbank drive and the trees along its easterly property line sits slightly elevated compared to the subject site.



Figure 1 - Image capture from City of London online mapping with 2021 aerial image. Scope of tree inventory noted by red dashed line.



3.0 METHODOLOGY

Field work was completed on January 28 & December 3, 2020 by RKLA staff member Michelle Peeters, ISA certified arborist ON 2129A. Two topographic surveys prepared by

MTE Ltd., dated December 16, 2019 & November 25, 2020 and were used as a base for the field work.

Trees were not tagged in the field. Trees within the given scope with a diameter at breast height (DBH) of ≥10cm were identified and assessed as individuals. Prominent hedge rows and groups of smaller trees were grouped and assessed as vegetation units rather than as individuals. Each individually assessed tree and vegetation unit were assigned a number which is identified in the tree data table and on the tree preservation plan. Individual tree identity numbers include 1 through 52, and vegetation unit identity numbers include Veg1 through Veg5.

The following information was recorded for each individual tree:

Genus + specific epithet (species)

Diameter at breast height (DBH) (centimeters)

Crown radius (meters)

Crown Condition (overall general vigour of crown)

Structural Condition (good, fair, poor)

General Comments

3.1 HEALTH ASSESSMENT

Trees were assessed following accepted arboricultural techniques and best practices using a limited visual inspection. The inspection included a 360 degree (if accessible) visual examination of the above-ground parts of each tree for structural defects including cavities, wounds, scars, external indicators of internal decay, evidence of insect presence, discoloured or deformed foliage, canopy and root distribution, and the overall condition of the tree. Evaluation of tree health was based on visible tree health indicators including live buds, foliage condition, deadwood, structural defects, form, and signs of disease or insect infestation. Field observations were reviewed against available online imagery of the site to assist in determining tree canopy health. Quantified health assessments included in the inventory are explained here:

Crown Condition Classification

- 5 Healthy: less than 10% crown decline
- 4 Slight decline: 11% 30% crown decline
- 3 Moderate decline: 31% 60% crown decline
- 2 Severe decline: 61% 90% crown decline
- 1 Dead No visible indication of living foliage or buds in crown

Structural Condition Classification

Good: Defects if present are minor (e.g. twig dieback, small wounds); defective tree part is small (e.g. 5-8 cm diameter limb) providing little if any risk.

Fair: Defects are numerous or significant (e.g. dead scaffold limbs); defective parts are moderate in size (e.g. limb greater than 5-8 cm in diameter).

Poor: Defects are severe (trunk cavity in excess of 50%); defective parts are large (e.g. majority of crown).

Dead: Tree exhibits no signs of life.

Hazard: Defects are severe and acute; defective part or collective defective parts render the tree a high risk threat to potential targets.

3.2 Critical Root Zones and Tree Preservation Barriers

The critical root zone of a tree is the portion of the root system that is the minimum necessary to maintain tree vitality and stability. Critical root zones are commonly prescribed by municipal bylaws based solely on DBH and/or drip line, and are typically expressed as a circular shape around the tree. There are a number of other factors, however, that are considered when establishing a critical root zone.

Factors that inform location and extent of a tree preservation barriers to protect the critical root zone include: species tolerance to root loss and other construction impacts (as established by authoritative resources and professional experience), tree trunk size (DBH), tree health and vigour, structural condition, landscape context, soil type, moisture availability, topography, ground cover, crown size (drip line) and balance, current physical root restrictions, visible root arrangement, relationship to neighbouring trees, relationship between tree and proposed construction, type of proposed construction, etc.

The City of London Tree Protection By-law defines the critical root zone as "the area of land within a radius of ten (10) cm from the trunk of a tree for every one (1) cm of trunk diameter".

Critical root zones will be protected in the field with tree preservation barriers.

4.0 BOUNDARY TREES & TREES BEYOND SUBJECT SITE

4.1 BOUNDARY TREE LEGISLATION

Note that, according to provincial legislation, a tree is considered a boundary tree if any part of the trunk before the first/lowest branch crosses the property line. Boundary trees are shared property of the two (or more) adjacent land owners.

Action associated with boundary trees is governed by provincial legislation:

Forestry Act, R.S.O. 1990, c. F.26

Boundary trees

10 (1) An owner of land may, with the consent of the owner of adjoining land, plant trees on the boundary between the two lands. 1998, c. 18, Sched. I, s. 21.

Trees common property

- (2) Every tree whose trunk is growing on the boundary between adjoining lands is the common property of the owners of the adjoining lands. 1998, c. 18, Sched. I, s. 21. Offence
- (3) Every person who injures or destroys a tree growing on the boundary between adjoining lands without the consent of the land owners is guilty of an offence under this Act. 1998, c. 18, Sched. I, s. 21.

4.2BOUNDARY TREES & TREES BEYOND THE SUBJECT SITE ASSOCIATED WITH THIS DEVELOPMENT

There are several boundary trees and trees beyond the subject site that will be impacted by this development. Consent is required from the appropriate adjoining landowners for lawful removal of the following 7 trees and 1 vegetation unit:

<u>Tree #39 (Manitoba Maple)</u> is located just north of the subject site, on 265 Springbank Drive. This tree is in poor condition, negatively affects the subject site, and will be impacted by construction. Removal is recommended, consent is required.

<u>Tree #40 (Manitoba Maple)</u> is a boundary tree - the common property of the subject site and 265 Springbank Drive. This tree is in poor condition, negatively affects the subject site, and will be impacted by construction. Removal is recommended, consent is required.

<u>Tree #44 (Hackberry)</u> is located just west of the subject site, on 265 Springbank Drive. This tree is generally in good condition, however it is growing on/rooted into an existing concrete retaining wall that does not appear to be in good condition. Required site grading will result in significant impacts to nearly 50% of the root mass. Removal is recommended, consent is required.

<u>Tree #45 (Hackberry)</u> is located just west of the subject site, on 265 Springbank Drive. This tree is generally in fair condition, however it is growing on/rooted into an existing concrete retaining wall that does not appear to be in good condition. Required site grading will result in significant impacts to nearly 50% of the root mass. Removal is recommended, consent is required.

<u>Tree #46 (Hackberry)</u> is located just west of the subject site, on 265 Springbank Drive. This tree is generally in fair condition, however it is growing on/rooted into an existing rocky retaining wall that does not appear to be in good condition. Required site grading will result in significant impacts to nearly 50% of the root mass. Removal is recommended, consent is required.

<u>Tree #47 (Black Walnut)</u> is located just west of the subject site, on 265 Springbank Drive. This tree is generally in fair condition, however it is growing on/rooted into an existing rocky retaining wall that does not appear to be in good condition. Required site grading will result in significant impacts to nearly 50% of the root mass. Removal is recommended, consent is required.

<u>Tree #51 (Manitoba Maple)</u> is a boundary tree - the common property of the subject site and 265 Springbank Drive. This tree is in poor condition and negatively affects the subject site. Required site grading will result in significant impacts to nearly 50% of the root mass. Removal is recommended, consent is required.

<u>Veg #5 (6 Emerald Cedars)</u> are located on or near the property line between the subject site and 187 Forest Hill Ave. These small trees are in conflict with a proposed wood fence. Removal is recommended, consent is required.

5.0 TREE INVENTORY AND PRESERVATION/REMOVAL RECOMMENDATIONS

5.1 TREE DATA CHART

The following recommendations are based on a combination of tree health/condition and requirements of the current site plan and servicing/grading plan.

Grey indicates recommended removal.

	GENERAL	SIZE				HEALTH	RECOMMENDATION				
ID#	BOTANICAL NAME	COMMON NAME	LOCATION	DBH (cm) -= approx	CANOPY RADIUS (m)	CROWN CONDITION	STRUCTURAL CONDITION	COMMENTS	PROPOSED ACTION	RATIONALE	CONSENT AND PRESERVATION REQUIREMENTS
1	Celtis occidentalis	Hackberry	subject site	~10	3	3	poor	Crooky stem, 1m west of fence line, elevated at base compared to subject site, low branched	Remove	Condition and proximity to proposed parking field	
2	Acer negundo	Manitoba Maple	subject site	~20, 15, 12	5	4	poor	Multistem 3, gnarly primary union at grade, rot at primary union, on slope epicormic growth, canopy heavy NE	Remove	Condition and proximity to proposed parking field	
3	Picea abies	Norway Spruce	subject site	~12	3	4	good	Supressed, vines up 2/3 of canopy, exposed roots, branched to grade, thin crown	Remove	construction impacts	
4	Picea abies	Norway Spruce	subject site	~30	4	4	good	Thin crown, branched to grade, canopy does not extend into subject site	Remove	construction impacts	
5	Acer negundo	Manitoba Maple	subject site	89	8	4	poor	Loose crown, large cavities in main trunk, epicormic through crown and from base, deadwood	Remove	Condition and construction	
6	Juglans nigra	Black Walnut	subject site	56	5	5	good	Straight trunk, full form, asphalt driveway butts up against SW side of tree	Remove	Construction of building	
7	Celtis occidentalis	Hackberry	subject site	17, 12	4	4	poor	Multistem 2, completely grown through ex. Chain link fence, crooky trunk, growing immediatley beside tree 6	Remove	Construction of building	
8	Celtis occidentalis	Hackberry	subject site	9	2.5	4	good	Entire westerly roots under asphalt, supressed	Remove	Construction of building	
9	Thuja occidentalis	White Cedar	subject site	12	2.5	5	good	Supressed, foundation planting for ex. Dwelling	Remove	Construction of building	
10	Thuja occidentalis	White Cedar	subject site	~30	3	5	fair	Supressed, foundation planting for ex. Dwelling	Remove	Construction of building	
11	Ulmus pumilia	Siberian Elm	subject site	26, 17	5	5	good	Multistem 2, open high crown	Remove	Construction of parking field	
12	Acer negundo	Manitoba Maple	subject site	52, 32, 28, 16, 14, 11	8	4	poor	Multistem 6, wide gnarly base, 2 fully dead and rotting stems, epicormic growth through crown and from base, many stems on 45d angles	Remove	Condition and construction of parking field	
13	Picea abies	Norway Spruce	subject site	~45	5	5	good	On small mound behind ex. Dwelling, limbed up 6m	Remove	Construction of building	
14	Thuja occidentalis	White Cedar	subject site	~25	2.5	5	good	foundation planting for ex. Shed	Remove	Construction of parking field	
15	Thuja occidentalis	White Cedar	subject site	~25	2.5	5	good	foundation planting for ex. Shed	Remove	Construction of parking field	
16	Thuja occidentalis	White Cedar	subject site	~25	3	5	good	foundation planting for ex. Shed	Remove	Construction of parking field	

17	Juglans nigra	Black Walnut	subject site	~50	7	5	good	Low branched, full form, no fence damage, 1 small buckthorn and 1 small hackberry at base	Preserve	Quality specimen, construction impacts can be minimized	tree protection barrier
18	Prunus sp	Ornamental Cherry	subject site	19, 16	4	5	fair	Included bark at primary union, primary union at 1m from grade	Remove	Conflict with proposed driveway	
19	Celtis occidentalis	Hackberry	subject site	20	3	5	good	Fence wrapped around trunk but no damage, full form	Remove	Conflict with proposed driveway	
20	Acer saccharinum	Silver Maple	BOUNDARY TREE with the City of London - within ultimate road widening	81	7	4	fair	l large low scaffold branch, cavities in scaffold branches, weak attachments, lost limbs, epicormic growth, raised grade at base, thin canopy	Remove	Condition and construction impacts	Consent from City required
21	Acer spp	Maple	City ROW	5	1	5	good	Recently planted street tree - not on City online tree mapping, not on survey	Remove	Conflict with proposed driveway	Consent from City required
22	Betula papyrifera	Paper Birch	subject site	33, 30, 29, 25, 23	7	5	good	Multistem 5, exposed roots, on slope, minor epicormic growth	Remove	Conflict with anticipated grading requirements	
23	Thuja occidentalis	White Cedar	subject site	22	4	5	good	part hedge with tree 24 & 25	Remove	Conflict with construction	
24	Thuja occidentalis	White Cedar	subject site	29	4	5	good	part hedge with tree 23 & 25	Remove	Conflict with construction	
25	Thuja occidentalis	White Cedar	subject site	26	4	5	fair	part hedge with tree 23 & 24, lean south toward fence	Remove	Conflict with construction	
26	Thuja occidentalis	White Cedar	subject site	36	5	5	fair	part hedge with tree 27 & 28, on slope, included bark, exposed roots, multi leader, supressed	Remove	Conflict with construction	
27	Thuja occidentalis	White Cedar	subject site	34	5	5	fair	part hedge with tree 26 & 28, on slope, bowed trunk, exposed roots	Remove	Conflict with construction	
28	Thuja occidentalis	White Cedar	subject site	39	5	4	poor	part hedge with tree 26 & 27	Remove	Conflict with construction	
29	Thuja occidentalis	White Cedar	subject site	26, 18	5	4	poor	Multistem 2, included bark at primary union, thin crown	Remove	Conflict with construction	
30	Thuja occidentalis	White Cedar	subject site	31	4	5	fair	multiple leaders, south end of hedge (trees 30-34)	Remove	Conflict with construction	
31	Thuja occidentalis	White Cedar	subject site	16, 15, 12	4	5	fair	Multistem 3	Remove	Conflict with construction	
32	Thuja occidentalis	White Cedar	subject site	15, 11, 10, 6, 5	4	4	poor	Multistem 5	Remove	Conflict with construction	
33	Thuja occidentalis	White Cedar	subject site	16, 13, 11,	4	3	fair	Multistem 4	Remove	Conflict with construction	
34	Thuja occidentalis	White Cedar	subject site	17, 15, 13, 12	4	3	fair	Multistem 4, north end of hedge (trees 30-34)	Remove	Conflict with construction	
35	Juglans nigra	Black Walnut	subject site	82	9	5	good	On slope, significant cavities with wound wood present, large specimen	Remove	Conflict with construction	
36	Celtis occidentalis	Hackberry	subject site	11	3	5	good	Sparse crown, low branched	Remove	Conflict with construction	
37	Picea abies	Norway Spruce	subject site	31	3.5	4	good	Sparse crown, branched to grade	Remove	Conflict with construction	
38	Thuja occidentalis	White Cedar	subject site	13, 13, 12, 10	6	5	poor	Multistem 4, 45 and 90 degree lean south, essentially laying horizontally on the ground, with upright correctional epicormic growth emerging from lateral trunk	Remove	Conflict with construction	
39	Acer negundo	Manitoba Maple	265 Springbank Dr	~40	6	4	poor	30 degree lean south over fence, significant trunk cavity, dead wood, crooky stems and scaffolds, 60% of crown south of fence	Remove	Construction impact & poor tree condition	Consent from 265 Springbank Drive required
40	Acer negundo	Manitoba Maple	BOUNDARY TREE 265 Springbank Dr & subject site	~50	5	4	poor	Basal rot, unbalanced crown, entire crown south of fence, epicormic growth, dead wood	Remove	Construction impact & poor tree condition	Consent from 265 Springbank Drive required
41	Fraxinus spp	Ash tree	subject site	11	2	3	fair	Straight trunk, no evidence of Emerald Ash Borer	Remove	tree species and conflict with	

										construction	
42	Juglans nigra	Black Walnut	subject site	19	3	5	good	On steep slope, supressed	Remove	Conflict with construction	
43	Juglans nigra	Black Walnut	subject site	21	4	5	good	Base of slope, supressed	Remove	Conflict with construction	
44	Celtis occidentalis	Hackberry	265 Springbank Dr	~30	5	5	good	West of fence, growing on/under/through concrete retaining wall, structural roots visible within subject site, straight trunk, full form	Remove	Conflict with construction	Consent from 265 Springbank Drive required
45	Celtis occidentalis	Hackberry	265 Springbank Dr	~28, 16	6	5	fair	West of fence, growing on/under/through concrete retaining wall, multistem 2, primary union just above grade, no structural roots visible within subject site	Remove	Conflict with construction	Consent from 265 Springbank Drive required
46	Celtis occidentalis	Hackberry	265 Springbank Dr	~18	5	5	fair	West of fence, roots growing into rocky wall, straight trunk, no visible large roots extending into subject site	Remove	Conflict with construction	Consent from 265 Springbank Drive required
47	Juglans nigra	Black Walnut	265 Springbank Dr	~22	5	5	fair	West of fence, roots growing into rocky wall, straight trunk, no visible large roots extending into subject site	Remove	Conflict with construction	Consent from 265 Springbank Drive required
48	Celtis occidentalis	Hackberry	subject site	21	5	5	good	Wide flare, roots intertwined with tree #49, on slope	Remove	Conflict with construction	
49	Juglans nigra	Black Walnut	subject site	19	5	5	good	Roots intertwined with tree #48, on slope	Remove	Conflict with construction	
50	Celtis occidentalis	Hackberry	subject site	25, 24	5	5	fair	Multistem 2 with included bark at primary union, primary union just above grade, on slope	Remove	Conflict with construction	
51	Acer negundo	Manitoba Maple	BOUNDARY TREE 265 Springbank Dr & subject site	~40, 40	9	4	poor	Multistem 2, west of fence, canopy extending well into subject site, on slope, no flare, rot and epicormic growth at base, epicormic growth in crown, *limited visual access to tree*	Remove	Conflict with construction	Consent from 265 Springbank Drive required
52	Pinus nigra	Austrian Pine	265 Springbank Dr	~50	7	5	fair	3 leaders emerging from tight primary union, tree on top side of existing retaining wall	Preserve	no construction impacts expected	none required
Vegeta	tion Units				•	•	•				
Veg 1	Thuja occidentalis	White Cedar	subject site	10 - 35	3 - 5	4 - 5	fair	13 individuals, typical loose crown of mature Cedar hedge, 1 individual leaning west	Remove	Conflict with construction	
Veg 2	Thuja occidentalis	White Cedar	subject site	8 - 12	2 - 4	3 - 5	fair	9 individuals, along ex. Chain link fence	Remove	conflict with proposed parking field	
Veg 3	Acer negundo Fraxinus spp Rhamnus spp	Manitoba Maple Ash Buckthorn	partial BOUNDARY with City	3 - 12	3 - 4	4 - 5	poor/fair	Approx. 20 individuals, scrubby hedge row along east property line, some multistem	Remove	overall construction, removal of undesirable species, improved sight lines	Consent from City required
Veg 4	Thuja occidentalis	White Cedar	City ROW	5 - 10	2	3	fair	3 individuals, scrubby form	Remove	overall construction, improved sight lines	Consent from City required
Veg 5	Thuja occidentalis Thuja occidentalis 'Smaragd'	White Cedar Emerald Cedar	BOUNDARY with 187 Forest Hill Ave	<8	1	5	good	6 individuals located on or immediately beside property line	Remove	conflict with construction, facilitate fence installation	Consent from owner of 187 Forest Hill Ave required

6.0 POTENTIAL CONSTRUCTION IMPACTS ON TREES

Several trees have been recommended for removal due to direct and unavoidable conflict with the proposed site layout and required site grading. Other trees that may be in proximity to the proposed construction are candidates for preservation. Trees to be preserved may be affected by the construction process, or by the construction itself. It is imperative that the design team and the construction crew understand the potential for, and the causes of tree damage. Trees recommended for preservation may experience some or all of the following potential construction impacts. Strategies and methods to avoid these impacts are outlined in the Construction Impact Mitigation Recommendations section of this report.

6.1 SOIL COMPACTION

Soil compaction is caused by heavy or repeated compression or vibration of the soil around the tree. Soil compaction reduces the amount and size of macro and micro pore space that is vital for subsurface movement of air and water. The harmful effects of soil compaction include, but are not limited to: slower water infiltration, poor aeration, reduced root growth and an overall increased susceptibility to biotic and abiotic stressors.

6.2 ROOT LOSS

Root loss occurs when roots are severed. The majority of roots are typically located within the top 60cm of soil and can extend outward up to three times the extent of the tree drip line. Excavation of any kind within the critical root zone* can sever roots. Two categories of roots need to be considered when evaluating impacts of root loss - small, fibrous absorbing roots, and large structural roots. Significant loss of either or both of these functions can cause stress and/or affect the structural stability of the tree. Note, however, that it is commonly accepted that healthy trees can typically tolerate and recover from the removal of approximately 33% (up to a maximum of 50%) of their root mass. Thorough consideration regarding extent of acceptable root removal is dependent on individual species characteristics, root loss distribution, and site specific conditions (ref. Trees and Development: A Technical Guide to Preservation of Trees During Land Development by Nelda Matheny and James R. Clark, 1998. Pg 72).

* Refer to 'Critical Root Zones and Tree Preservation Barriers" in this report for definition.

6.3 GRADE CHANGES

Lowering of the grade around trees has immediate and long term effects on trees. Lowering of grade requires immediate root loss from cutting the roots which results in water stress from the root removal and potential reduced structural stability.

Raising the grade around a tree can be equally damaging. The addition of fill over the root zone of a tree alters the roots' ability for normal water and gas exchange that is necessary for healthy root growth and stability. Fill essentially suffocates the roots and can lead to the slow and eventual decline of the tree.

6.4 MECHANICAL DAMAGE

Mechanical damage is caused by physical contact with a tree that damages the tree to any degree. During land development and construction activities, there is an increased risk of both minor and fatal mechanical damage to trees from construction equipment. Minor damage can create entry points for insects and pathogens, and fatal damage can cause irreparable structural damage.

6.5 CHANGES TO EXPOSURE - SUN AND WIND

Trees can be negatively affected by <u>increased exposure</u> to sun or wind when neighbouring trees are removed. This can be of particular concern when 'interior trees' (trees that have developed surrounded by other trees) are suddenly exposed to forest edge conditions. These trees may experience higher intensity of direct sunlight resulting in leaf scald, and instability due to increased wind and snow loads.

Trees can be negatively affected by <u>decreased exposure</u> to sunlight. Proposed development that includes tall buildings located to the south and west of mature existing trees can greatly reduce the amount of daily direct sunlight. While this change in environment may not cause the immediate or eventual death of a tree, it can certainly slow development and alter growing habits and patterns, and must therefore be a consideration when evaluating trees for potential preservation.

6.6 SOIL CONTAMINATION

Soil health around a tree can be compromised by contamination from spills or leaks of fuels, solvents, or other construction related fluids.

6.7 WATER AVAILABILITY

Grading and servicing requirements for development can affect water availability for trees. Trees may experience a loss of available water due to a lowered water table or the capture or redirection of subsurface and/or overland flow. Conversely, trees may experience an increase of available water due to changes in site grading and storm water retention efforts.

The successful survival of the trees to be preserved is largely dependent on adhering to the construction impact mitigation recommendations that follow.

7.0 Construction Impact Mitigation Recommendations

The following general recommendations are provided to guide the removal process, mitigate construction impacts, and ensure compliance with provincial, federal, and municipal regulatory requirements. Some of the recommendations listed below are noted to be undertaken by an ISA certified arborist.

7.1 PRE-CONSTRUCTION RECOMMENDATIONS

- a) Prior to any construction activity, tree preservation fencing is to be installed as per the attached tree preservation drawings and detail.
- b) Trees approved for removal are to be clearly indicated in the field (marked with spray paint or other agreed upon method) by the project arborist or landscape architect prior to any tree removal operations. All removals to be undertaken by an ISA certified arborist.
- c) In accordance with the Migratory Birds Convention Act, 1994, all removals must take place between September 1st and March 31st to avoid disturbing nesting migratory birds. If tree removal occurs between April 1st and August 31st, a biologist is required to complete a search for nests. Once cleared, the contractor has 48 hours to remove. If removal does not occur within 48 hours, another search will be required.
- d) Care should be taken during the felling operation to avoid damaging the branches, stems, trunks, and roots of nearby trees to be preserved. Where possible, all trees are to be felled towards the construction zone to minimize impacts on adjacent vegetation. All removals to be undertaken by an ISA certified arborist.
- e) It is recommended that the existing ground-layer vegetation at the base of trees to be preserved remain intact within the critical root zone so as not to disturb the soil around the base of the existing trees.
- f) Final site grading plans should ensure that the existing soil moisture conditions are maintained.

7.2 RECOMMENDATIONS RELATED TO THE CONSTRUCTION PROCESS

- a) Tree preservation fencing is to be maintained in good condition and effective for the duration of construction until all construction activity is complete or as per the project arborist or landscape architect.
- b) Tree preservation fencing is to remain intact as per the tree preservation drawings, and can only be temporarily removed with the express written consent from the project arborist or landscape architect. Should tree preservation fencing be temporarily relocated or moved, it is to be reinstated as per the tree preservation plans as soon as possible.
- c) No construction, excavation, adding of fill, stockpiling of construction material, or heavy equipment is permitted within the critical root zone/within the tree preservation fencing.
- d) When excavation near a tree is required, and it is anticipated that roots will be severed and exposed, duration of exposure is to be minimized to prevent root desiccation.
- e) During the excavation process, roots 25mm or larger that are severed and exposed should be hand pruned to leave a clean-cut surface. To be undertaken by

an ISA certified arborist. Exposed severed roots that cannot be covered in soil on the same day as the cuts are made are to be kept moist. Exposed roots are to be kept moist by covering them with water soaked burlap or any other means available to prevent them from drying out. Adequate moisture levels are to be maintained until such time as topsoil has been replaced satisfactorily or as otherwise directed by the contract administrator.

- f) Avoid idling heavy equipment under or within close proximity to trees to be preserved to prevent canopy damage from exposure to the heat of the exhaust.
- g) Broken branches on trees within the subject site to be preserved should be cleanly cut as soon as possible after the damage has occurred. To be undertaken by an ISA certified arborist. Should branches on City owned trees be damaged by or during construction, the contractor is to notify City of London Forestry Operations as soon as possible. No person(s) other than City staff or the City's designated contractor may perform work on any City tree.
- h) Regular communication with the site supervisor and regular monitoring of the site by the project arborist or landscape architect is recommended to ensure proper procedures are followed and protection barriers are maintained. It is the responsibility of the site supervisor to promptly contact the project arborist if any concerns or questions arise regarding trees.
- i) Watering of preserved trees may be required during construction. Watering details including frequency, timing, method, and volume will be determined by the consulting arborist and the contract administrator.

7.3 Post-construction recommendations

- a) Avoid discharging rain water leaders adjacent to retained trees, as this may result in an overly moist environment which can cause root rot.
- b) After all work is completed, tree preservation fences and any other impact mitigation paraphernalia can be removed under the direction of the project arborist or landscape architect.
- c) A final review must be undertaken by the project arborist or landscape architect to ensure that all mitigation measures as described above have been met.
- d) Post construction monitoring of trees may be required. Monitoring schedule to be determined with design team and City consensus.

8.0 DISCLAIMER

The assessment of the trees presented within this report has been made using accepted arboricultural techniques. These include a visual examination of the above-ground parts

of each tree for structural defects, scars, external indications of decay, evidence of insect presence, discoloured foliage, the general condition of the trees and the surrounding site, as well as the proximity of property and people. None of the trees examined were dissected, cored, probed, or climbed, and detailed root crown examinations involving excavation were not undertaken.

Notwithstanding the recommendations and conclusions made in this report, it must be realized that trees are living organisms and their health and vigour is constantly changing. They are not immune to changes in site conditions or seasonal variations in the weather.

While reasonable efforts have been made to ensure the trees recommended for retention are healthy, no guarantees are offered or implied, that these trees or any part of them will remain standing.

Note that this arborist report has been prepared using the latest drawings and information provided by the client. Any subsequent design or site plan changes affecting trees may require revisions to this report. Any new information or drawings are to be provided to RKLA prior to report submission to planning authorities

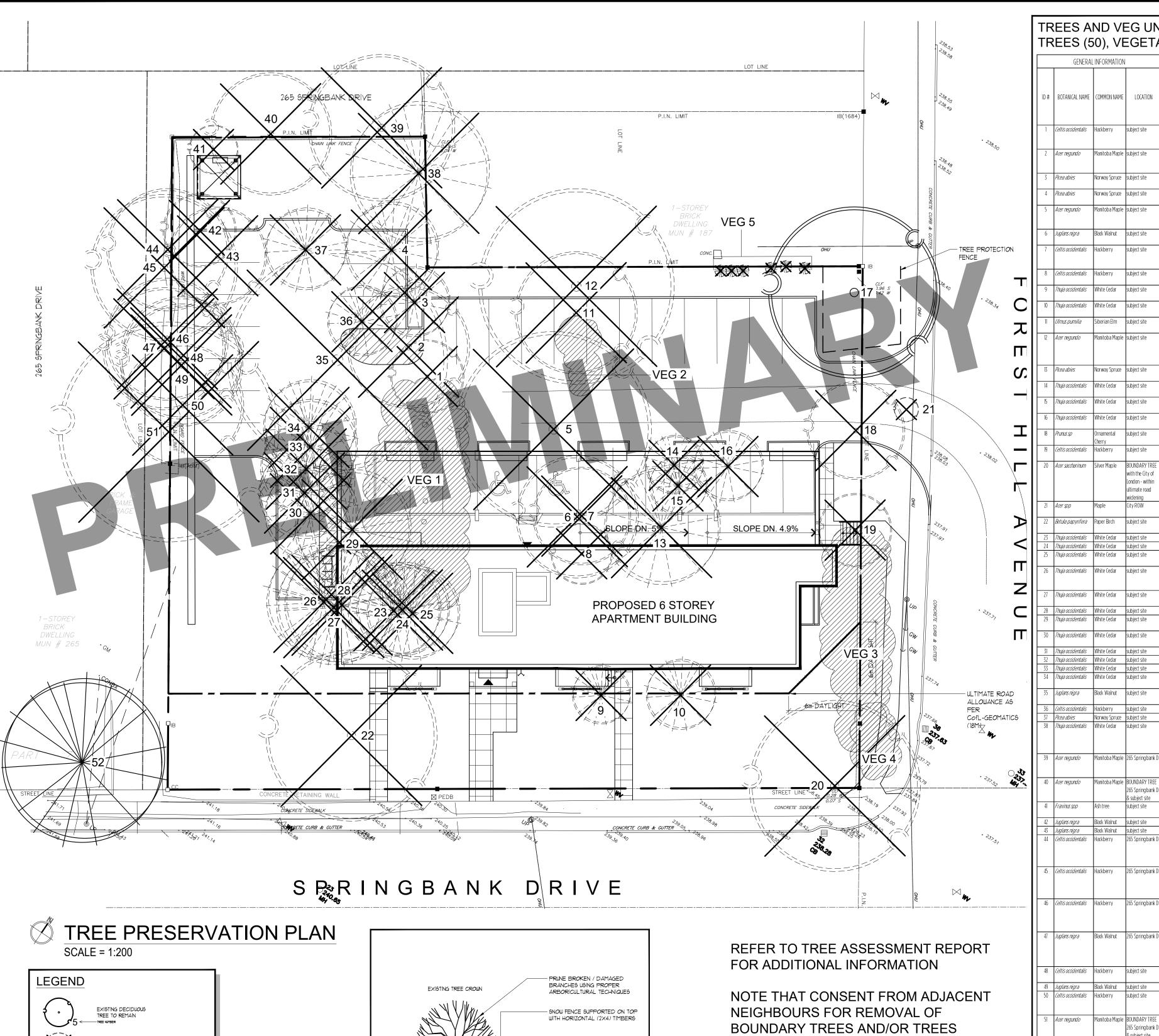
9.0 CONTACT INFORMATION

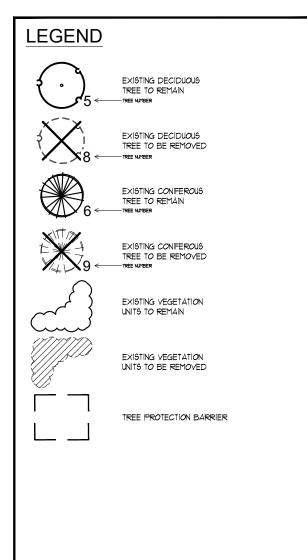
Office:

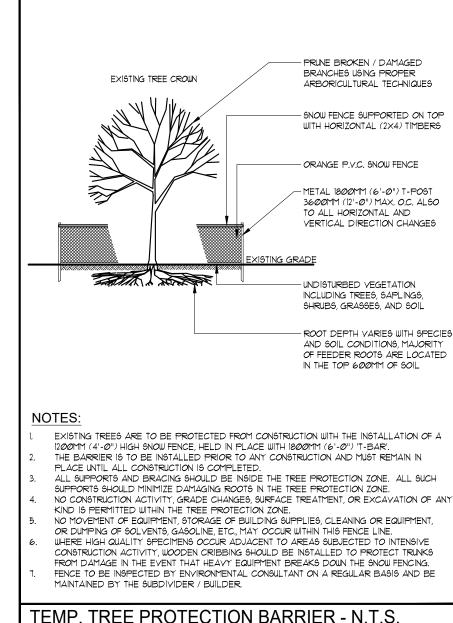
Ron Koudys Landscape Architects Inc. 368 Oxford Street East London, Ontario N6A 1V7

Ph: 519-667-3322 Fax: 519-645-2474

10.0 APPENDIX A - TREE PRESERVATION DRAWING







BEYOND THE SUBJECT SITE IS REQUIRED FOR THIS DEVELOPMENT

NOTE THAT CONSENT FROM THE CITY OF LONDON IS REQUIRED FOR THE REMOVAL OF TREES WITHIN THE CITY ROW

BOTANICAL NAME COMMON NAME

TREES AND VEG UNITS RECOMMENDED FOR REMOVAL TREES (50), VEGETATION UNITS (4)

RECOMMENDATION

RATIONALE

CONSENT AND

PRESERVATION

GENERAL INFORMATION

				~ = approx	CANOPY	CROWN	STRUCTUR				REQUIREMEN'
1	Celtis occidentalis	Hackberry	subject site	~10	3	3	poor	Crooky stem, 1m west of fence line, elevated at base compared to subject site, low	Remove	Condition and proximity to proposed parking field	
2	Acer negundo	Manitoba Maple	subject site	~20, 15, 12	5	4	poor	branched Multistem 3, gnarly primary union at grade,	Remove	Condition and proximity to	
7	<u>«</u>	N. C	1: 1: 2	12	7			rot at primary union, on slope epicormic growth, canopy heavy NE		proposed parking field	
3	Picea abies Picea abies		subject site subject site	~12 ~30	3	4	good	Supressed, vines up 2/3 of canopy, exposed roots, branched to grade, thin crown Thin crown, branched to grade, canopy does	Remove	construction impacts	
5	Acer negundo	Norway Spruce Manitoba Maple	,	*50 89	8	4	good	not extend into subject site Loose crown, large cavities in main trunk,	Remove Remove	construction impacts Condition and construction	
J	Acer negariao	ппанкова парте	Subject site	09	0	+	poor	epicormic through crown and from base, deadwood	Kelllove	condition and construction	
6	Juglans nigra	Black Walnut	subject site	56	5	5	good	Straight trunk, full form, asphalt driveway butts up against SW side of tree	Remove	Construction of building	
7	Celtis occidentalis	Hackberry	subject site	17, 12	4	4	poor	Multistem 2, completely grown through ex. Chain link fence, crooky trunk, growing	Remove	Construction of building	
8	Celtis occidentalis	Hackberry	subject site	9	2.5	4	good	immediatley beside tree 6 Entire westerly roots under asphalt,	Remove	Construction of building	
9	Thuja occidentalis	White Cedar	subject site	12	2.5	5	good	supressed Supressed, foundation planting for ex.	Remove	Construction of building	
10	Thuja occidentalis	White Cedar	subject site	~30	3	5	fair	Dwelling Supressed, foundation planting for ex.	Remove	Construction of building	
11	Ulmus pumilia	Siberian Elm	subject site	26, 17	5	5	good	Dwelling Multistem 2, open high crown	Remove	Construction of parking	
12	Acer negundo	Manitoba Maple	subject site	52, 32, 28, 16, 14, 11	8	4	poor	Multistem 6, wide gnarly base, 2 fully dead and rotting stems, epicormic growth through	Remove	field Condition and construction of parking field	
								crown and from base, many stems on 45d angles			
13	Picea abies		subject site	~45	5	5	good	On small mound behind ex. Dwelling, limbed up 6m	Remove	Construction of building	
14	Thuja occidentalis	White Cedar	subject site	~25	2.5	5	good	foundation planting for ex. Shed	Remove	Construction of parking field	
15	Thuja occidentalis	White Cedar	subject site	~25	2.5	5	good	foundation planting for ex. Shed	Remove	Construction of parking field	
16	Thuja occidentalis	White Cedar	subject site	~25	3	5	good	foundation planting for ex. Shed	Remove	Construction of parking field	
18	Prunus sp Celtis occidentalis	Ornamental Cherry Hackberry	subject site	19, 16	3	5	fair	Induded bark at primary union, primary union at Im from grade Fence wrapped around trunk but no	Remove Remove	Conflict with proposed driveway Conflict with proposed	
20	Celtis occidentalis Acer saccharinum	Hackberry Silver Maple	subject site BOUNDARY TREE	20 81	7	4	good fair	l ence wrapped around trunk but no damage, full form Harge low scaffold branch, cavities in	Remove Remove	driveway	Consent from City
∠V	, rec succial il lul	Parison Habits	with the City of London - within ultimate road	, UI		4	ıaıl	scaffold branches, weak attachments, lost limbs, epicormic growth, raised grade at base, thin canopy	veiunng	impacts	required
21	Acer spp	Maple	widening City ROW	5	1	5	good	Recently planted street tree - not on City	Remove	Conflict with proposed	Consent from Cit
22	Betula papyrifera	Paper Birch	subject site	33, 30, 29,	7	5	good	online tree mapping, not on survey Multistem 5, exposed roots, on slope, minor	Remove	driveway Conflict with anticipated	required
23	Thuja occidentalis	White Cedar	subject site	25, 23 22	4	5	good	epicormic growth part hedge with tree 24 & 25	Remove	grading requirements Conflict with construction	
24 25	Thuja occidentalis Thuja occidentalis	White Cedar White Cedar	subject site subject site	29 26	4	5	good fair	part hedge with tree 23 & 25 part hedge with tree 23 & 24, lean south	Remove Remove	Conflict with construction Conflict with construction	
26	Thuja occidentalis	White Cedar	subject site	36	5	5	fair	toward fence part hedge with tree 27 & 28, on slope, included bark, exposed roots, multi leader,	Remove	Conflict with construction	
27	Thuja occidentalis	White Cedar	subject site	34	5	5	fair	supressed part hedge with tree 26 & 28, on slope, bowed trunk, exposed roots	Remove	Conflict with construction	
28 29	Thuja occidentalis Thuja occidentalis	White Cedar White Cedar	subject site subject site	39 26, 18	5	4	poor	part hedge with tree 26 & 27 Multistem 2, included bark at primary union,	Remove Remove	Conflict with construction Conflict with construction	
30	Thuja occidentalis	White Cedar	subject site	31	4	5	fair	thin crown multiple leaders, south end of hedge (trees	Remove	Conflict with construction	
31	Thuja occidentalis	White Cedar	subject site	16, 15, 12	4	5	fair	30-34) Multistem 3	Remove	Conflict with construction	
32 33	Thuja occidentalis Thuja occidentalis	White Cedar White Cedar	subject site subject site	15, 11, 10, 6, 5 16, 13, 11, 5	4	3	poor fair	Multistem 5 Multistem 4	Remove Remove	Conflict with construction Conflict with construction	
34	Thuja occidentalis	White Cedar	subject site	17, 15, 13, 12	4	3		Multistem 4, north end of hedge (trees 30- 34)	Remove	Conflict with construction	
35	Juglans nigra	Black Walnut	subject site	82	9	5	good	On slope, significant cavities with wound wood present, large specimen	Remove	Conflict with construction	
36 37 38	Celtis occidentalis Picea abies	Norway Spruce	subject site	31	3.5	5 4 5	good	Sparse crown, low branched Sparse crown, branched to grade	Remove Remove	Conflict with construction Conflict with construction	
00	Thuja occidentalis	White Cedar	subject site	13, 13, 12, 10	6	כ	poor	Multistem 4, 45 and 90 degree lean south, essentially laying horizontally on the ground, with upright correctional epicormic growth	Remove	Conflict with construction	
39	Acer negundo	Manitoba Maple	265 Springbank Dr	~40	6	4	poor	emerging from lateral trunk 30 degree lean south over fence, significant trunk cavity, dead wood, crooky stems and	Remove	Construction impact & poor tree condition	Springbank Driv
40	Acer negundo	Manitoba Maple	BOUNDARY TREE	~50	5	4	poor	scaffolds, 60% of crown south of fence Basal rot, unbalanced crown, entire crown	Remove	Construction impact & poor	required Consent from 26
41	Fraxinus spp	Ash tree	265 Springbank Dr & subject site subject site	11	2	3	fair	south of fence, epicormic growth, dead wood Straight trunk, no evidence of Emerald Ash	Remove	tree condition tree species and conflict	Springbank Driv required
41	Juglans nigra	Black Walnut	subject site	19	3	5	qood	Straight trunk, no evidence of Emeraid Ash Borer On steep slope, supressed	Remove	with construction Conflict with construction	
43	Juglans nigra	Black Walnut	subject site	21	4	5	good	Base of slope, supressed	Remove	Conflict with construction	Consont from 30
44	Celtis occidentalis	Hackberry	265 Springbank Dr	~30	5	5	good	West of fence, growing on/under/through concrete retaining wall, structural roots visible within subject site straight trunk full.	Remove	Conflict with construction	Consent from 26 Springbank Driv
45	Coltic accident-1	Hackborn	765 (nrinah) N	"no 16	· c	г	falls	visible within subject site, straight trunk, full form	Domes	Conflict with construct	required
+J	Celtis occidentalis	Hackberry	265 Springbank Dr	~28, 16	6	5	fair	West of fence, growing on/under/through concrete retaining wall, multistem 2, primary union just above grade, no structural roots	Remove	Conflict with construction	Consent from 26 Springbank Driv required
46	Celtis occidentalis	Hackberry	265 Springbank Dr	~18	5	5	fair	union just above grade, no structural roots visible within subject site West of fence, roots growing into rocky wall,	Remove	Conflict with construction	required Consent from 26
+ U	cerus occidentalis	Hackbelly	zoo apringpank Dr	~10))	ıdlí	West of fence, roots growing into rocky wall, straight trunk, no visible large roots extending into subject site	veiling	commet with construction	Springbank Driv required
47	Juglans nigra	Black Walnut	265 Springbank Dr	~22	5	5	fair	West of fence, roots growing into rocky wall,	Remove	Conflict with construction	Consent from 26
71	zugrun b HIYI d	JOHN WAGIIN	202 ShiriRngiik Ni	77	ر		ıaıl	straight trunk, no visible large roots extending into subject site	veninag	COMMICE WITH CONSTRUCTION	Springbank Driv required
40	Collination	۰۰ بانامول	culais se si s	21	-	-		,	D	Conflict	, coquited
48	Celtis occidentalis	Hackberry Black Walnut	subject site	21	5	5	good	Wide flare, roots intertwined with tree #49, on slope Roots intertwined with tree #48, on slope	Remove	Conflict with construction Conflict with construction	
49 50	Juglans nigra Celtis occidentalis	Hackberry	subject site subject site	25, 24	5	5	good fair	Multistem 2 with included bark at primary union, primary union just above grade, on	Remove Remove	Conflict with construction	
51	Acer negundo	Manitoba Maple	BOUNDARY TREE	~40, 40	9	4	poor	slope Multistem 2, west of fence, canopy extending	Remove	Conflict with construction	Consent from 26
			265 Springbank Dr & subject site					well into subject site, on slope, no flare, rot and epicormic growth at base, epicormic growth in crown, *limited visual access to tree*			Springbank Driv required
_	on Units Thuja occidentalis	White Cedar	subject site	10 - 35	7.0	4-5	fair	13 individuals, typical loose crown of mature	Remove	Conflict with construction	I
	Thuja occidentalis	White Cedar	subject site	8 - 12		3-5		Cedar hedge, 1 individual leaning west 9 individuals, along ex. Chain link fence	Remove	conflict with proposed	
	Acer negundo		partial BOUNDARY	3 - 12				Approx. 20 individuals, scrubby hedge row	Remove	parking field overall construction,	Consent from Ci
	Fraxinus spp Rhamnus spp	Ash Buckthorn	with City	. J. 16	+		2017 TUIT	along east property line, some multistem		removal of undesirable species, improved sight	required
2.1	Thuja occidentalis	White Cedar	City ROW	5 - 10	2	3	fair	3 individuals, scrubby form	Remove	lines overall construction,	Consent from Cit
J 4	*** ** ***	White Cedar	BOUNDARY with	<8	1	5	good	6 individuals located on or immediately	Remove	improved sight lines conflict with construction,	required Consent from ov 187 Forest Hill Av
g 4 g 5	Thuja occidentalis Thuja occidentalis	Emerald Cedar	187 Forest Hill Ave					beside property line		facilitate fence installation	Loroct Hill As

CONSTRUCTION IMPACT MITIGATION RECOMMENDATIONS

PRE-CONSTRUCTION RECOMMENDATIONS

a) PRIOR TO ANY CONSTRUCTION ACTIVITY, TREE PRESERVATION FENCING IS TO BE INSTALLED AS PER THE ATTACHED TREE PRESERVATION DRAWINGS AND DETAIL. b) WHERE HIGH QUALITY SPECIMENS TO BE PRESERVED ARE ADJACENT TO AREAS SUBJECT TO INTENSIVE CONSTRUCTION ACTIVITIES, THESE TREES ARE TO HAVE ADDITIONAL PROTECTION MEASURES IMPLEMENTED TO PROTECT THEIR TRUNKS FROM MECHANICAL DAMAGE. THESE MEASURES MAY INCLUDE SURROUNDING THE TRUNK WITH WOOD PLANKS. TREES THAT REQUIRE ADDITIONAL PROTECTION WILL BE CLEARLY IDENTIFIED ON THE TREE PRESERVATION PLAN WITH DETAILED INFORMATION ON SPECIFIC PROTECTION MEASURES.

c) TREES APPROVED FOR REMOVAL ARE TO BE CLEARLY INDICATED IN THE FIELD (MARKED WITH SPRAY PAINT OR OTHER AGREED UPON METHOD) BY THE PROJECT ARBORIST OR LANDSCAPE ARCHITECT PRIOR TO ANY TREE REMOVAL OPERATIONS. ALL REMOVALS TO BE UNDERTAKEN BY AN ISA CERTIFIED ARBORIST.

d) IN ACCORDANCE WITH THE MIGRATORY BIRDS CONVENTION ACT, 1994 AND TO COINCIDE WITH THE APPROPRIATE BAT TIMING WINDOWS, ALL REMOVALS MUST TAKE PLACE BETWEEN OCTOBER IST AND MARCH 3IST TO AVOID DISTURBING NESTING MIGRATORY BIRDS AND BATS. IF TREES, SHRUBS OR GROUND VEGETATION REMOVAL OCCURS BETWEEN APRIL 16T AND SEPTEMBER 30TH, A BIOLOGIST IS REQUIRED TO COMPLETE A SEARCH FOR NESTS / BAT HABITAT POTENTIAL (IN THE EVENT THAT A SNAG TREE NEEDS TO BE REMOVED) AND ONCE CLEARED, THE CONTRACTOR HAS 48 HOURS TO REMOVE. IF REMOVAL DOES NOT OCCUR WITHIN 48 HOURS, ANOTHER SEARCH WILL BE REQUIRED. e) CARE SHOULD BE TAKEN DURING THE FELLING OPERATION TO AVOID DAMAGING THE BRANCHES, STEMS, TRUNKS, AND ROOTS OF NEARBY TREES TO BE PRESERVED. WHERE POSSIBLE, ALL TREES ARE TO BE FELLED TOWARDS THE CONSTRUCTION ZONE TO MINIMIZE IMPACTS ON ADJACENT VEGETATION. ALL REMOVALS TO BE UNDERTAKEN BY

f) IT IS RECOMMENDED THAT THE EXISTING GROUND-LAYER VEGETATION AT THE BASE OF TREES TO BE PRESERVED REMAIN INTACT WITHIN THE CRITICAL ROOT ZONE SO AS NOT TO DISTURB THE SOIL AROUND THE BASE OF THE EXISTING TREES.

G) FINAL SITE GRADING PLANS SHOULD ENSURE THAT THE EXISTING SOIL MOISTURE CONDITIONS ARE MAINTAINED.

h) SOME TREES MAY BE CANDIDATES FOR PRE-CONSTRUCTION ROOT PRUNING TO HELP REDUCE STRESS AND PREPARE THE TREE FOR NEARBY CONSTRUCTION ACTIVITY. THESE TREES ARE TO BE IDENTIFIED ON THE TREE PRESERVATION PLAN ALONG WITH ROOT PRUNING SPECIFICATIONS. TO BE UNDERTAKEN BY AN ISA CERTIFIED ARBORIST. RECOMMENDATIONS RELATED TO THE CONSTRUCTION PROCESS

a) TREE PRESERVATION FENCING IS TO BE MAINTAINED IN GOOD CONDITION AND EFFECTIVE FOR THE DURATION OF CONSTRUCTION UNTIL ALL CONSTRUCTION ACTIVITY IS COMPLETE OR AS PER THE PROJECT ARBORIST OR LANDSCAPE ARCHITECT.

) TREE PRESERVATION FENCING IS TO REMAIN INTACT AS PER THE TREE PRESERVATION DRAWINGS, AND CAN ONLY BE TEMPORARILY REMOVED WITH THE EXPRESS WRITTEN CONSENT FROM THE PROJECT ARBORIST OR LANDSCAPE ARCHITECT. SHOULD TREE PRESERVATION FENCING BE TEMPORARILY RELOCATED OR MOVED, IT IS TO BE REINSTATED AS PER THE TREE PRESERVATION PLANS AS SOON AS POSSIBLE. c) NO CONSTRUCTION, EXCAYATION, ADDING OF FILL, STOCKPILING OF CONSTRUCTION MATERIAL, OR HEAVY EQUIPMENT IS PERMITTED WITHIN THE CRITICAL ROOT ZONE/WITHIN

THE TREE PRESERVATION FENCING. d) WHEN EXCAYATION NEAR A TREE IS REQUIRED, AND IT IS ANTICIPATED THAT ROOTS WILL BE SEVERED AND EXPOSED, DURATION OF EXPOSURE IS TO BE MINIMIZED TO PREVENT ROOT DESICCATION.

e) DURING THE EXCAVATION PROCESS, ROOTS 25MM OR LARGER THAT ARE SEVERED AND EXPOSED SHOULD BE HAND PRUNED TO LEAVE A CLEAN-CUT SURFACE. TO BE UNDERTAKEN BY AN ISA CERTIFIED ARBORIST. EXPOSED SEVERED ROOTS THAT CANNOT BE COVERED IN SOIL ON THE SAME DAY AS THE CUTS ARE MADE ARE TO BE KEPT MOIST. EXPOSED ROOTS ARE TO BE KEPT MOIST BY COVERING THEM WITH WATER SOAKED BURLAP OR ANY OTHER MEANS AVAILABLE TO PREVENT THEM FROM DRYING OUT. ADEQUATE MOISTURE LEVELS ARE TO BE MAINTAINED UNTIL SUCH TIME AS TOPSOIL HAS BEEN REPLACED SATISFACTORILY OR AS OTHERWISE DIRECTED BY THE CONTRACT

f) AVOID IDLING HEAVY EQUIPMENT UNDER OR WITHIN CLOSE PROXIMITY TO TREES TO BE PRESERVED TO PREVENT CANOPY DAMAGE FROM EXPOSURE TO THE HEAT OF THE

) BROKEN BRANCHES ON TREES WITHIN THE SUBJECT SITE TO BE PRESERVED SHOULD BE CLEANLY CUT AS SOON AS POSSIBLE AFTER THE DAMAGE HAS OCCURRED. TO BE UNDERTAKEN BY AN ISA CERTIFIED ARBORIST. SHOULD BRANCHES ON CITY OWNED TREES BE DAMAGED BY OR DURING CONSTRUCTION, THE CONTRACTOR IS TO NOTIFY THE LOCAL MUNICIPAL FORESTRY OR URBAN FORESTRY DEPARTMENT AS SOON AS POSSIBLE. NO PERSON(S) OTHER THAN CITY STAFF OR THE CITY'S DESIGNATED CONTRACTOR MAY PERFORM WORK ON ANY CITY TREE.

h) OPEN TRENCHING WITHIN A CRITICAL ROOT ZONE IS PROHIBITED. ALTERNATIVE EXCAVATION METHODS SUCH AS HORIZONTAL BORING AND VACUUM EXCAVATION ARE REQUIRED WHERE PROPOSED SERVICES OR INSTALLATION REQUIREMENTS CONFLICT WITH CRITICAL ROOT ZONES. IF, DURING CONSTRUCTION, THERE IS CONCERN REGARDING THE FEASIBILITY OF EMPLOYING TRENCHLESS EXCAVATION METHODS, THE CONTRACTOR IS TO IMMEDIATELY INFORM AND CONSULT WITH THE CONTRACT ADMINISTRATOR, CONSULTING ENGINEER AND CONSULTING ARBORIST TO FIND A SOLUTION.) FORM NEW CONCRETE SIDEWALKS, IF PROPOSED, WITH FIBRE EXPANSION MATERIAL IN PLACE OF WOOD FORMS WHERE THE TRUNK FLARE OF A TREE CONFLICTS WITH (15 IN DIRECT CONTACT WITH) EXISTING CONCRETE SIDEWALKS.

) SIDEWALKS TO BE REPLACED THAT ARE IN CLOSE PROXIMITY TO TREES SHOULD REMAIN IN PLACE AS LONG AS POSSIBLE OR UNTIL THE REPLACEMENT SIDEWALKS ARE READY TO BE INSTALLED. EXISTING AGGREGATE BASE MATERIAL TO BE LEFT IN PLACE

k) REGULAR COMMUNICATION WITH THE SITE SUPERVISOR AND REGULAR MONITORING OF THE SITE BY THE PROJECT ARBORIST OR LANDSCAPE ARCHITECT IS RECOMMENDED TO ENSURE PROPER PROCEDURES ARE FOLLOWED AND PROTECTION BARRIERS ARE MAINTAINED. IT IS THE RESPONSIBILITY OF THE SITE SUPERVISOR TO PROMPTLY CONTACT THE PROJECT ARBORIST IF ANY CONCERNS OR QUESTIONS ARISE REGARDING

WATERING OF PRESERVED TREES MAY BE REQUIRED DURING CONSTRUCTION. WATERING DETAILS INCLUDING FREQUENCY, TIMING, METHOD, AND VOLUME WILL BE DETERMINED BY THE CONSULTING ARBORIST AND THE CONTRACT ADMINISTRATOR. POST-CONSTRUCTION RECOMMENDATIONS

a) AVOID DISCHARGING RAIN WATER LEADERS ADJACENT TO RETAINED TREES, AS THIS MAY RESULT IN AN OVERLY MOIST ENVIRONMENT WHICH CAN CAUSE ROOT ROT. b) AFTER ALL WORK IS COMPLETED, TREE PRESERVATION FENCES AND ANY OTHER IMPACT MITIGATION PARAPHERNALIA CAN BE REMOVED UNDER THE DIRECTION OF THE PROJECT ARBORIST OR LANDSCAPE ARCHITECT.

c) A FINAL REVIEW MUST BE UNDERTAKEN BY THE PROJECT ARBORIST OR LANDSCAPE ARCHITECT TO ENSURE THAT ALL MITIGATION MEASURES AS DESCRIBED ABOVE HAVE

D) POST CONSTRUCTION MONITORING OF TREES MAY BE REQUIRED. MONITORING

SCHEDULE TO BE DETERMINED WITH DESIGN TEAM AND CITY CONSENSUS.

RECOMMENDATION

RATIONALE

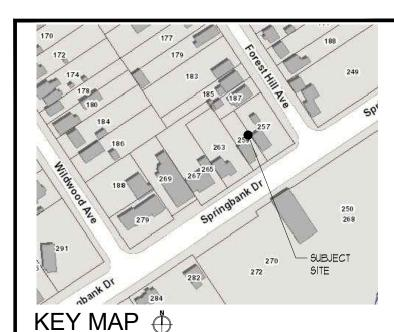
uction impacts car

union, tree on top side of existing retaining

CONSENT AND

PRESERVATION

REQUIREMENTS







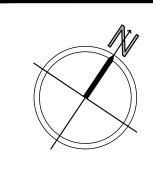
ALL DRAWINGS REMAIN THE PROPERTY OF THE LANDSCAPE ARCHITECT AND SHALL NOT BE REPRODUCED OR REUSED WITHOUT THE LANDSCAPE ARCHITECTS WRITTEN PERMISSION.


THIS DRAWING SHALL NOT BE USED FOR CONSTRUCTION OR TENDER PURPOSES UNLESS SIGNED AND DATED BY RONALD H. KOUDYS, OALA, CSLA, LANDSCAPE ARCHITECT, LONDON, ONTARIO (519) 667-3322.

Ronald H. Koudys, O.A.L.A. C.S.L.A. DATE

APR.14.2 <i>0</i> 23	REISSUED FOR SPA	٦.
2022.07.06	ISSUED FOR SPA	6.
2022.06.14	ISSUED FOR REVIEW	5.
2021.01.13	ISSUED FOR REZONING	4.
2020.12.21	ISSUED FOR REVIEW	3.
2 <i>0</i> 2 <i>0.</i> 02.10	ISSUED FOR REVIEW	2.
2020.01.30	ISSUED FOR COORDINATION	1.
DATE	DESCRIPTION	No.

PLOTTING INFORMATION: PLOTTED DATE = 2023.04.14 PLOTTED SCALE = 1:1





257 - 259SPRINGBANK DRIVE LONDON, ONTARIO

DATE:	SCALE:	DRAWING No.
JANUARY 2020	AS NOTED	
DRAWN: RKLA Inc.	CHECKED BY:	T — 1
PROJECT No.		
19-		